

### NJ Scenic Byways Program

**Enhancing Your Byway** 





### Involve All Partners in Identifying **Enhancement Opportunities**

### LEGEND: Proposed Byway Enhancements



Public open space includes county/municipal lands, NJ DEP lands and federal lands (National Park Service and Fish & Wildlife Service properties).

GIS data sources: NJ Department of Environmental Protection; NJ Department of Agriculture, NJDepartment of Transportation, SJBC/Rutgers University











### 3

## Enhancement Opportunities: A Scaled Approach



### Corridor Wide:

 Unified and consistent physical presence along the byway



### Community-Based

 Welcoming appearance that encourages visitors to stop and stay longer




### Site Specific

 Enhancements to existing destinations or the creation of new ones





## Corridor-Wide: Create an Outdoor Museum



Photograph courtesy of LHHC by Todd Wilkins

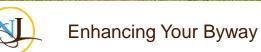
NJ Scenic Byways Program






## Corridor-Wide: Involve the Community and Young People







### Community-Based: Get Visitors Out of Their Car








**Enhancing Your Byway** 




# Community-Based: Create a More Welcoming Appearance







# Community-Based: Byways are for People Too





# Site Specific: Create a Place to Tell Your Story









### How to Contact Us

**Enhancing Your Byway** 

